

MAP OF UKRAINE WITH KHARKIV HIGHLIGHTED



KHARKIV



Kharkiv or Kharkov is the second-largest city of Ukraine. Located in the north-east of the country, it is the largest city of the Slobozhanshchyna historical region. By its territorial expansion on September 6, 2012 the city increased its area from about 310 to 350 square kilometres

The city was founded in 1654 and was a major centre of Ukrainian culture in the Russian Empire. Kharkiv was the first city in Ukraine to acknowledge Soviet power in December 1917 and it was the capital of the Ukrainian Soviet Socialist Republic until January 1935, when the capital was moved to Kiev. Kharkiv is the administrative centre of the Kharkiv Oblast and of the surrounding Kharkiv district, at the same time having a special status within the country.

Proletarskaya Street




COAT OF ARMS OF KHARKIV



FAMOUS PLACES IN KHARKIV

Freedom Square




Gorky Park



FAMOUS PLACES IN KHARKIV

Memorial to 23 August 1943, the end of German occupation during



Train station



Love statue




Mirror stream



FAMOUS PLACES IN KHARKIV

Cascade



The Eternal Flame





THE END

GRECHANAYA JULIA FROM 6-A THANK YOU FOR YOUR ATTENTION!!!