

# What is geography?



- The study of spatial variation
- How and why things differ from place to place on the surface of the earth
- The study of how observable spatial patterns evolved through time

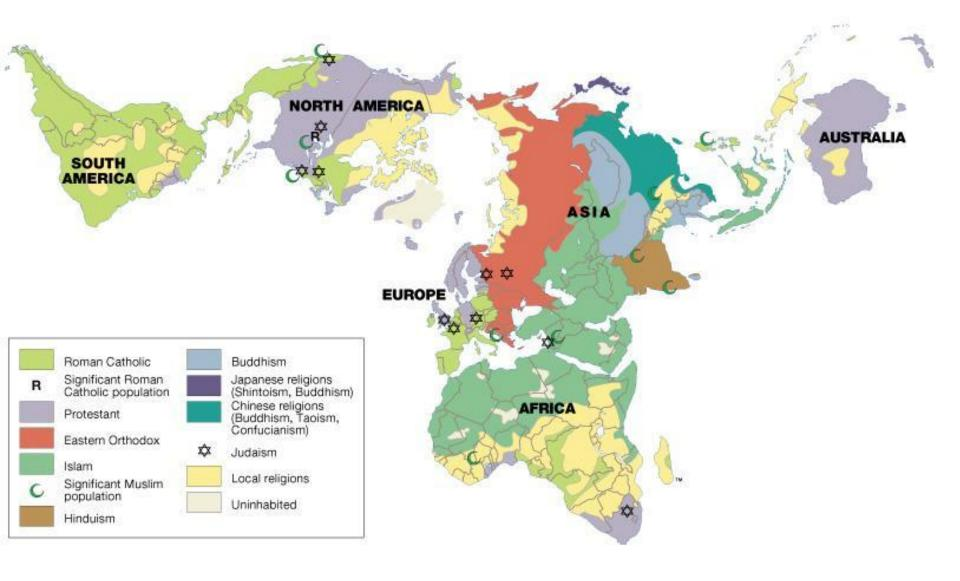


# What is geography?

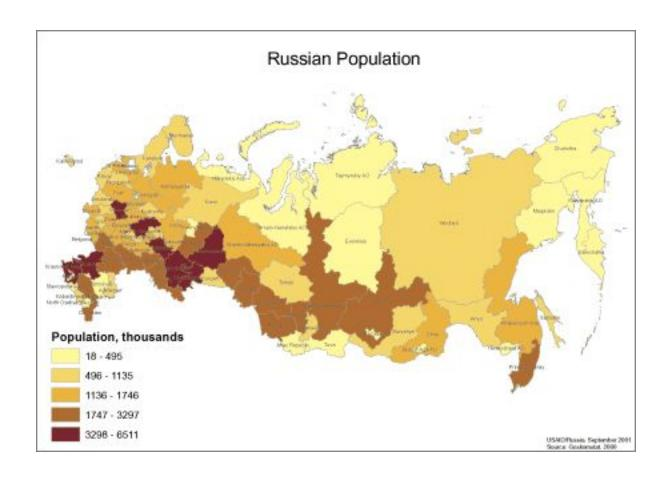


- Geography is a spatial science
- Spatial behavior of people
- Spatial relationships between places
- Spatial processes that create or maintain those behaviors and relationships

#### Spatial variation: predominant religion



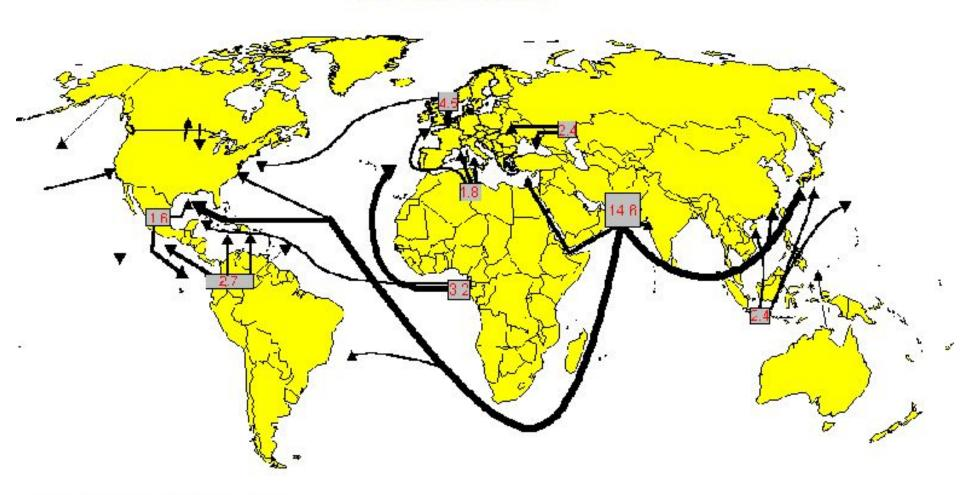
### Spatial behavior of people: population



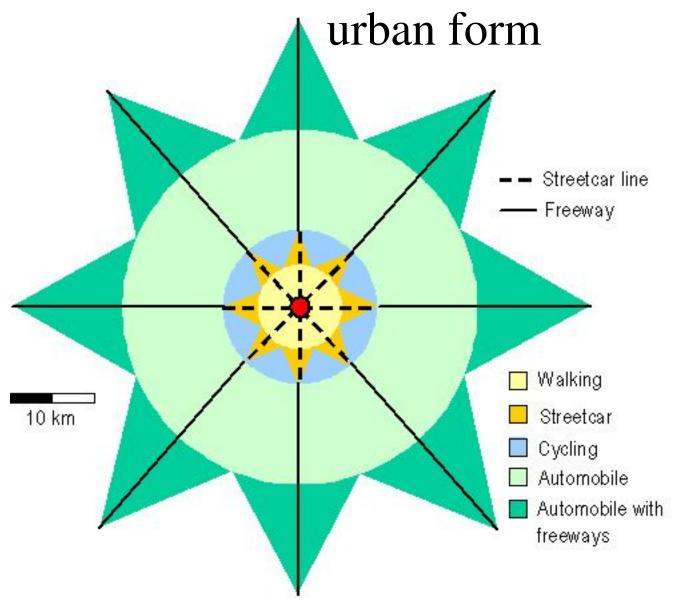
#### Spatial relationships between places: trade

World Crude Oil Flows 1997

34.8 Million Barrels Per Day



# Spatial processes: commuting and



- 1) Location: the meaning of relative and absolute position on the earth's surface
- Sample terms: Latitude and longitude, site and situation, direction, distance, scale
- Skills: Map reading, identification
- Questions: Where is \_\_\_\_? Where is \_\_\_\_\_ relative to where I am?

- 2) Place: the distinctive and distinguishing physical and human characteristics of locales
- Sample terms: Physical and cultural landscapes, sense of place
- Skills: Description, compare and contrast
- Questions: What does \_\_\_\_\_ look like? Why?
  How is it different from \_\_\_\_\_?

- 3) Relationships within places: the development and consequences of human-environment relationships
- Sample terms: Ecosystems, natural resources, environmental pollution
- Skills: Evaluation, analysis
- Questions: What human-environment relationships are occurring? How do they affect the place and its inhabitants?

- 4) Movement: patterns and change in human spatial interaction on the earth
- Sample terms: Migration, diffusion, globalization
- Skills: Explanation, prediction
- Questions: How has this spatial pattern developed? Will it continue to change?
   What does it mean for the places involved?

- 5) Regions: how they form and change
- Sample terms: Formal vs. functional regions
- Skills: Synthesis, application
- Questions: How has this spatial pattern developed? Will it continue to change?
   What does it mean for the places involved?